## Redistricting



#### Overview

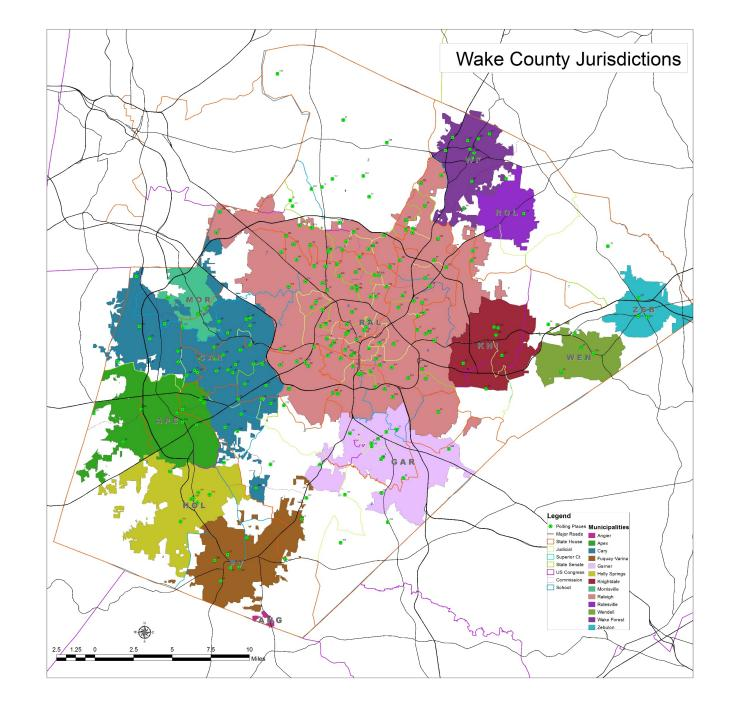
- How the counties update address ranges to account for jurisdictional changes (e.g., redistricting, municipal incorporations etc.)
- How voters are mapped to those address ranges, and associated with jurisdictions
- The audits we perform to ensure that voters are assigned to the proper jurisdictions
- The future: Moving from address ranges to an automated geospatial solution

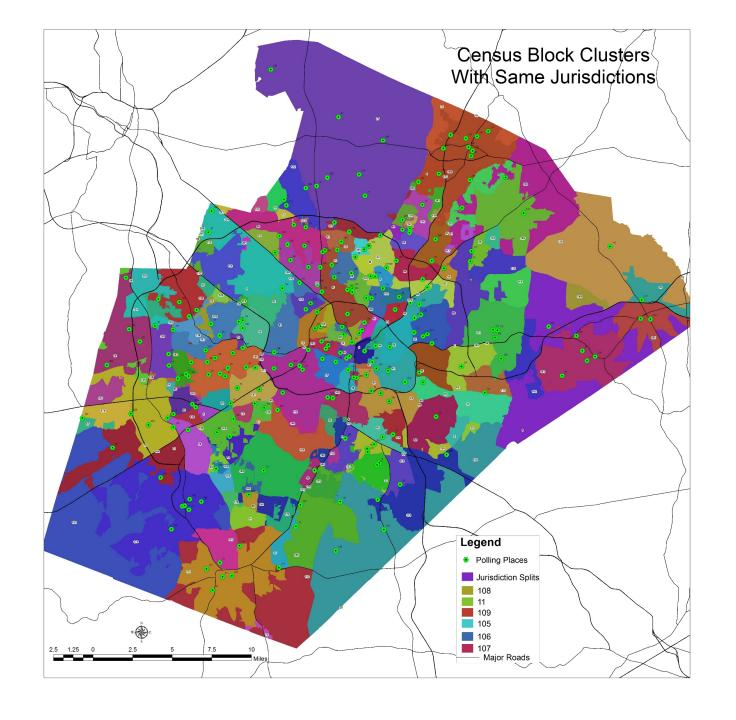
## STATEWIDE JURISDICTIONS

- US Congress
- State House
- State Senate
- County Boundary
- Judicial Districts
- Prosecutorial Districts
- Superior Courts

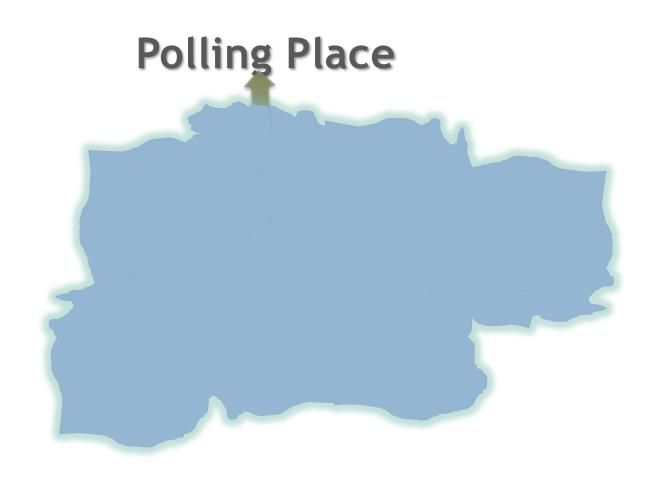
#### LOCAL JURISDICTIONS

- Municipality, Municipal Districts, Wards, Townships
- Commissioner
- School
- Fire
- Water, Sewer and Sanitary





#### Precincts & Precinct Splits



#### **Address Ranges**

							Results	List													4
	Low	High	OE	Dir	Street Name	Тур	Sfx	City	St	Zip	PCT	MUNI	CONG	SUPCT	JUD	NCSEN	NCHSE	PROS	VTD	<b>A</b>	Ā.
•	1600	1698	E		BETTYS	TRL		BURLINGTON	NC	27215	01		13	15A	15A	24	064	17	01		1
	1601	1699	0		BETTYS	TRL		BURLINGTON	NC	27215	01		13	15A	15A	24	064	17	01	_	1
	2600	2998	E		CHARLEY	LN		BURLINGTON	NC	27215	01		13	15A	15A	24	064	17	01		
	2601	2999	0		CHARLEY	LN		BURLINGTON	NC	27215	01		13	15A	15A	24	064	17	01		
	5600	6298	E		HOLT CROSS	RD		BURLINGTON	NC	27215	01		13	15A	15A	24	064	17	01		
	5601	6299	0		HOLT CROSS	RD		BURLINGTON	NC	27215	01		13	15A	15A	24	064	17	01		
	6500	6768	E	S	NC HWY 49			BURLINGTON	NC	27215	01		13	15A	15A	24	064	17	01		i
	CE7E	CZOE	0	C	NC UNA 40			DUDUNCTON	NC	27215	01		10	154	154	24	DEA	17	01	<u>I</u>	4

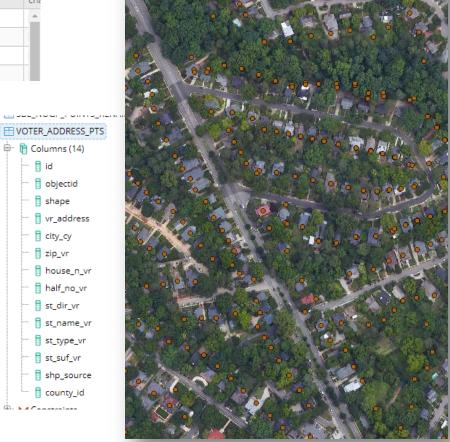
#### **GIS Datasets**

#### **Address Points**

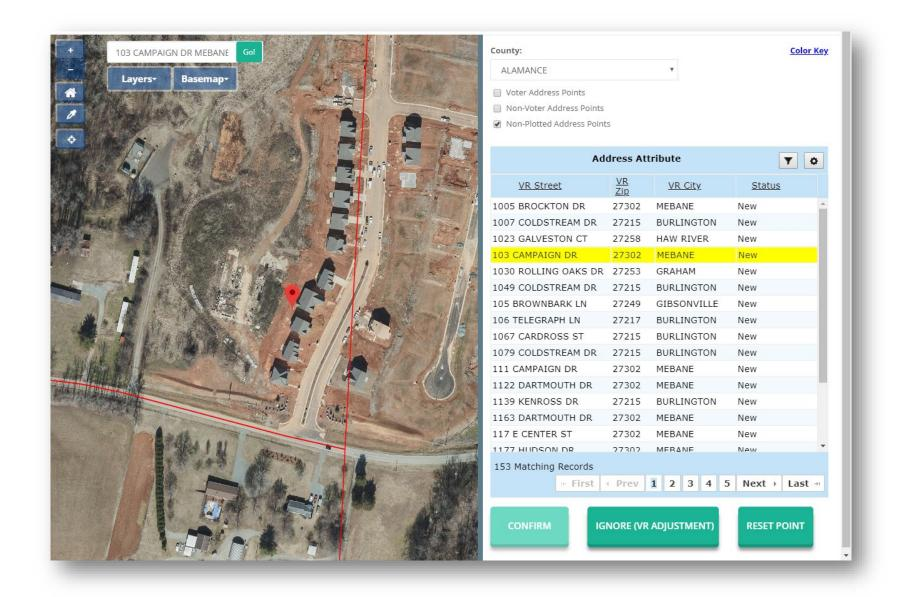
. (	Output Explain Messages Notifications Query History											
4	id [PK] integer	objectid integer	shape geometry	vr_address character varying (200)	city_cy character varying (120)	zip_vr character varying (20)	house_n_vr integer	half_no_vr character varying (1)	st_ cha			
	9113037	1	0101000020D80	425 VALLEY DR	WINSTON-SALEM	27107	425	[null]	_			
	9113038	2	0101000020D80	745 BAILEY RD	WINSTON-SALEM	27107	745	[null]				
	9113039	3	0101000020D80	469 INVERNESS DR	WINSTON-SALEM	27107	469	[null]				
	9113040	4	0101000020D80	3416 FRIENDSHIP LEDFOR	WINSTON-SALEM	27107	3416	[null]				

#### **Geocoded Voters**

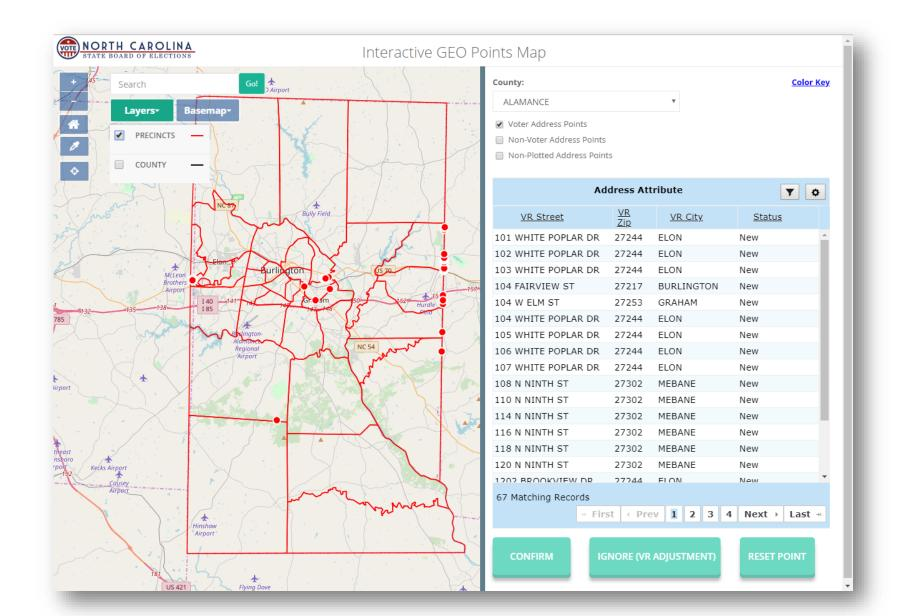
year	mapped-voters	not-mapped	%un-mapped
2013	6,481,197	339,670	5.20%
2018	6,897,448	96,620	1.40%
2019	6,690,100	154,277	2.30%



#### Audit Results



#### Audit Results

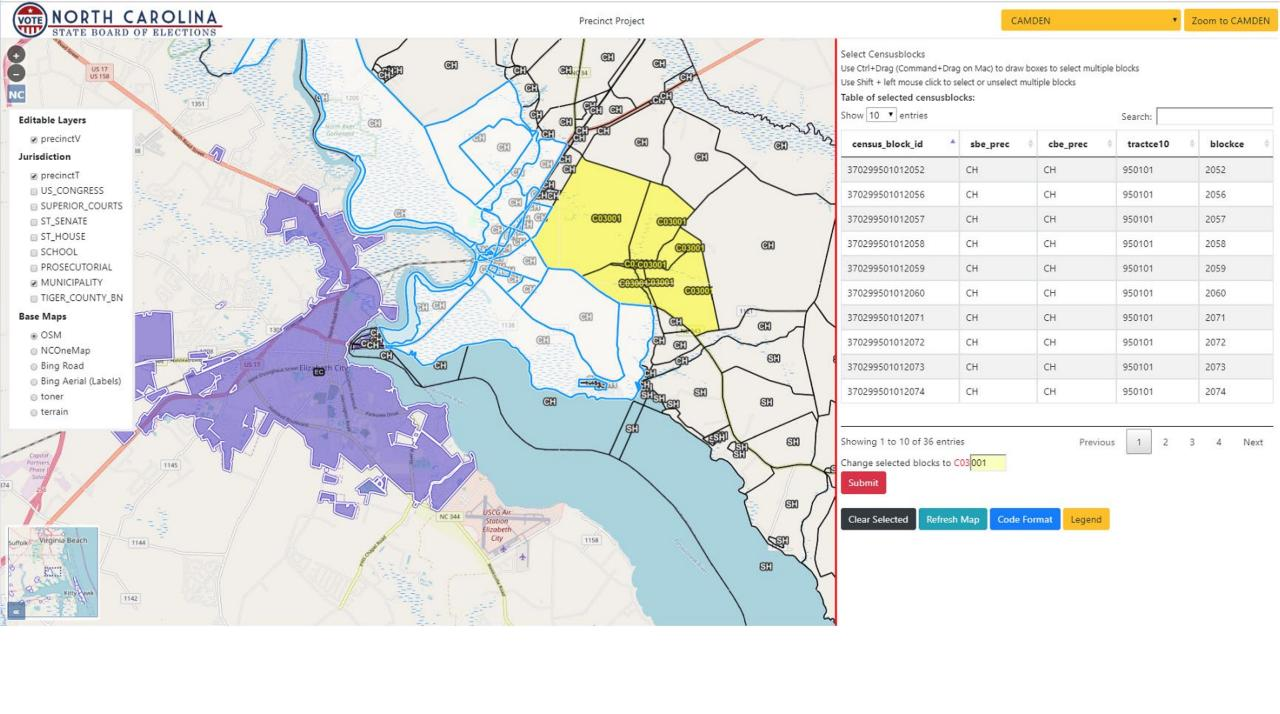


#### Audit Results

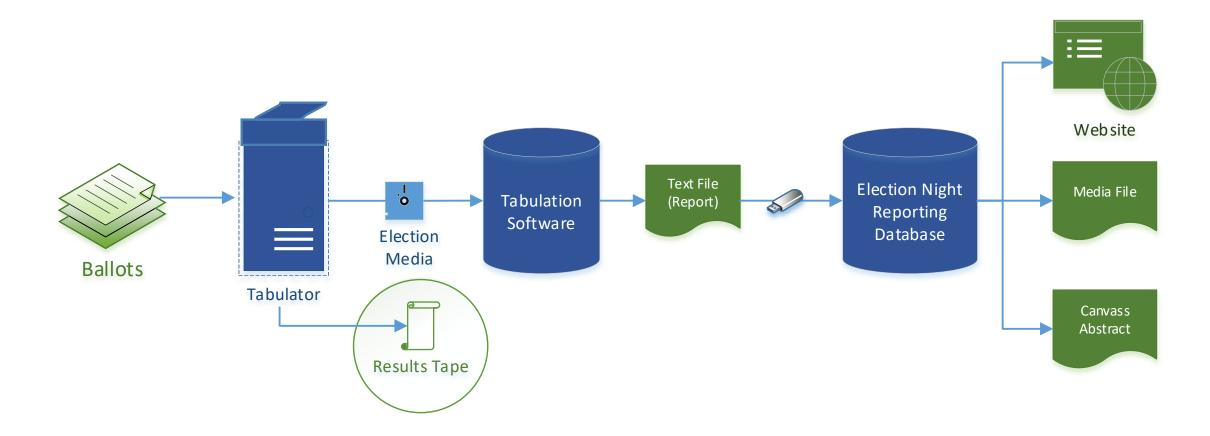
4	Α	В	С	D	Е	F	G	Н	1	J	K	L
1	county_id	county_nr	voters	no_geos	precinct	county	state_hou	state_sen	us_congre	prosecuto	superior_c	judicial
2	1	ALAMANO	98520	188	138	20	90	89	89	89	89	89
3	2	ALEXANDE	23216	9	35	11	11	11	11	9	9	9
4	3	ALLEGHAN	6917	18	7	22	4	0	0	3	3	3
5	4	ANSON	15629	396	128	16	0	11	0	11	11	11
6	5	ASHE	17848	739	429	48	15	0	0	1	1	1
7	6	AVERY	11180	1342	140	15	23	24	2	2	1	2
8	7	BEAUFOR1	31623	1539	220	9	3	7	1	4	4	4
9	8	BERTIE	12572	400	9	2	2	2	0	0	0	0
10	9	BLADEN	21494	519	63	45	33	33	12	4	3	4
11	10	BRUNSWI	101081	844	0	0	0	0	0	0	0	0
12	11	BUNCOME	189522	395	290	61	245	225	226	245	20	245
13	12	BURKE	52994	620	135	75	40	15	14	15	14	4
14	13	CABARRU!	132531	3661	447	140	143	129	110	129	120	129
15	14	CALDWELL	49927	1850	686	90	98	36	37	37	33	37
16	15	CAMDEN	7404	644	46	0	0	0	0	0	0	0
17	16	CARTERET	50299	1278	22	2	0	0	0	0	0	0
18	17	CASWELL	14362	124	6	19	6	2	0	2	2	2
19	18	CATAWBA	98907	57	242	98	238	238	38	98879	237	201
20	19	CHATHAM	52265	4148	81	32	28	21	29	21	19	21
21	20	CHEROKEE	20741	894	1085	0	0	0	0	0	0	0
22	21	CHOWAN	9589	9	3	0	0	0	0	0	0	0
23	22	CLAY	8351	493	431	8	9	9	9	9	0	9
24	23	CLEVELAN	61033	32	3	8	17	1	0	1	1	1
25	24	COLUMBU	34032	492	94	23	53	42	3	2	0	2
26	25	CRAVEN	66305	899	4	0	4	4	4	4	0	4
27	26	CUMBERL	202171	4724	338	4	233	115	115	115	112	115
28	27	CURRITUC	19343	1114	0	1	0	0	0	0	0	0
29	28	DARE	28439	2044	6	0	0	0	0	0	0	0
30	29	DAVIDSON	103333	2275	223	59	76	14	13	23	23	23
31	30	DAVIE	28568	244	27	9	6	6	4	6	5	6
32	31	DUPLIN	28146	550	8	7	7	4	1	3	3	3
33	32	DURHAM	218619	11050	266	19	235	203	114	204	306	204
34	33	EDGECOM	33731	751	15	3	3	2	1	2	3	2
35	34	FORSYTH	247072	10813	424	75	341	119	64	64	126	64
36	35	FRANKLIN	42166	3763	379	79	93	8	8	85	85	85

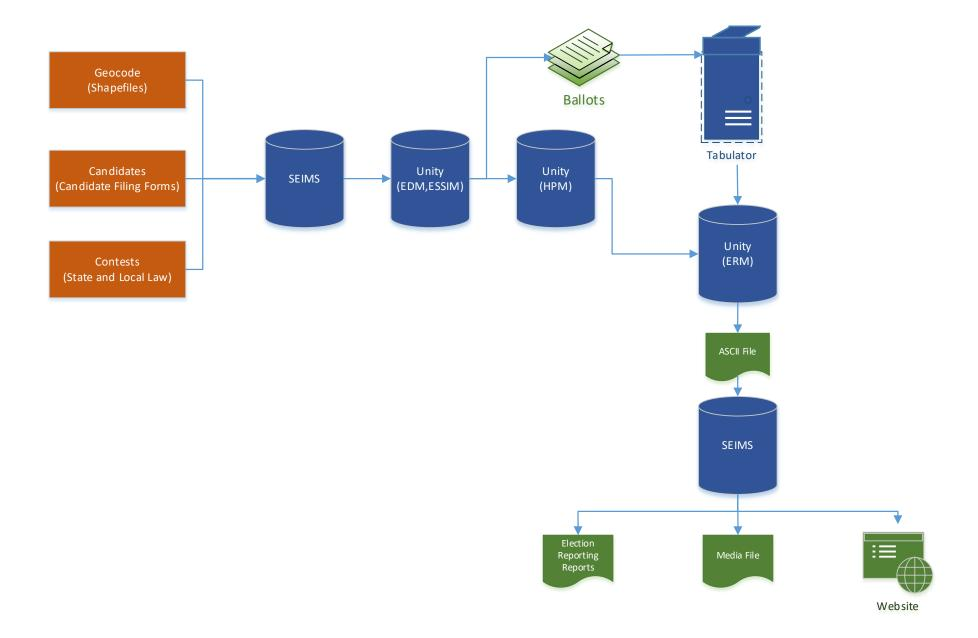
# Appendix





#### Voting Data Flow

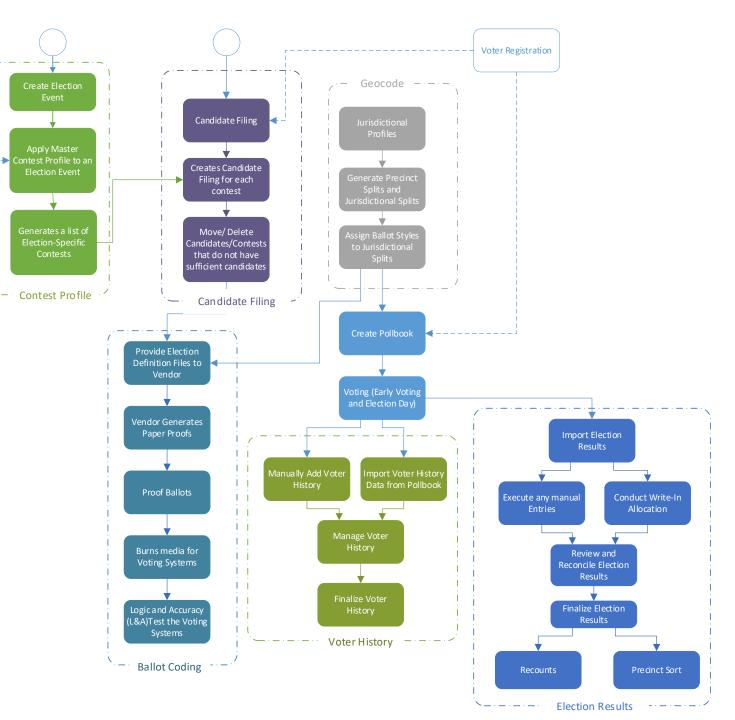


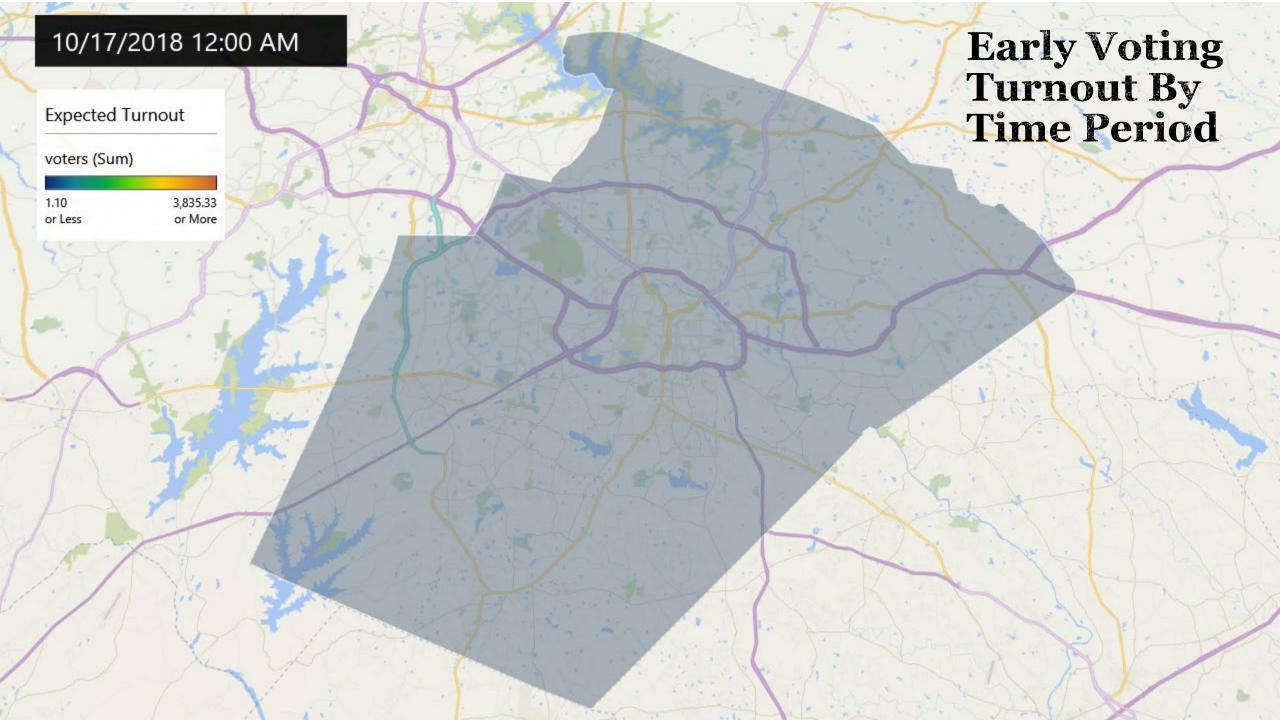


# Election Data Flows

**Master Contest** 

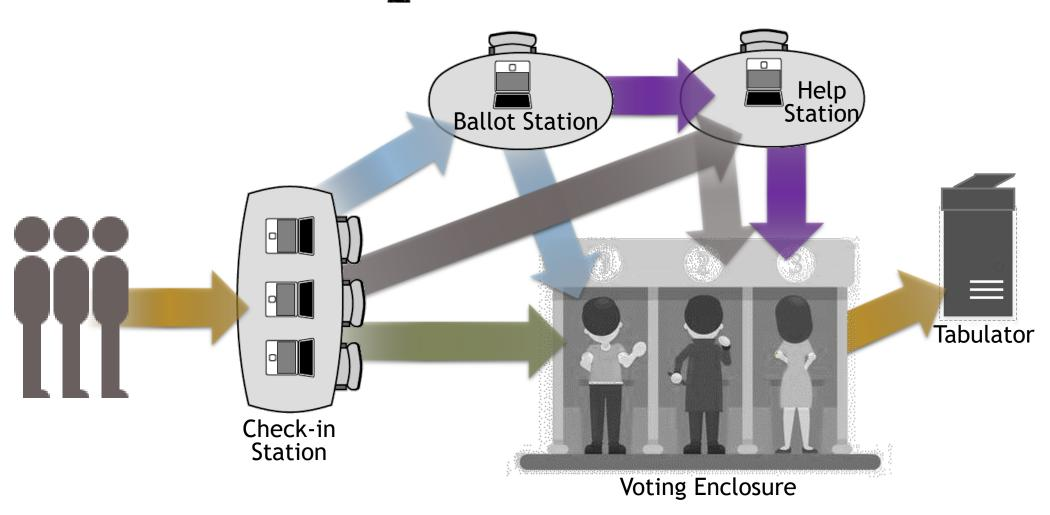
Profile



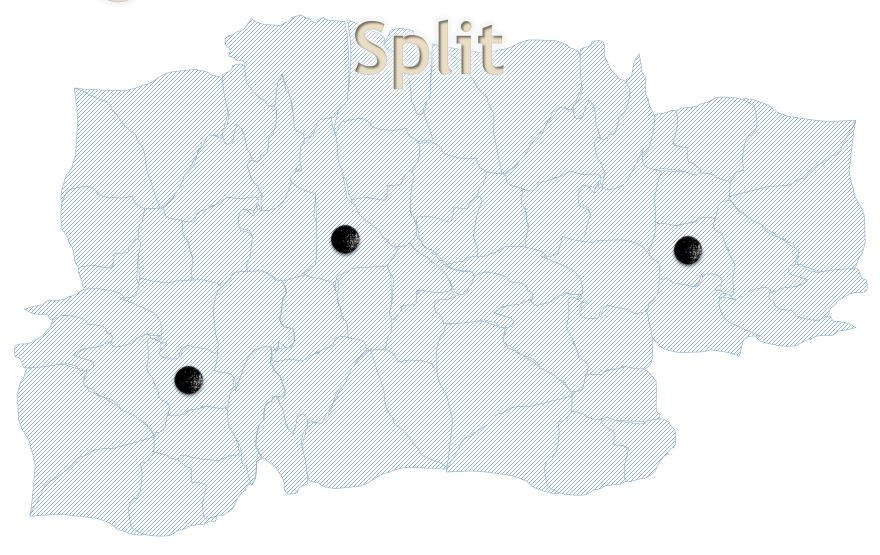


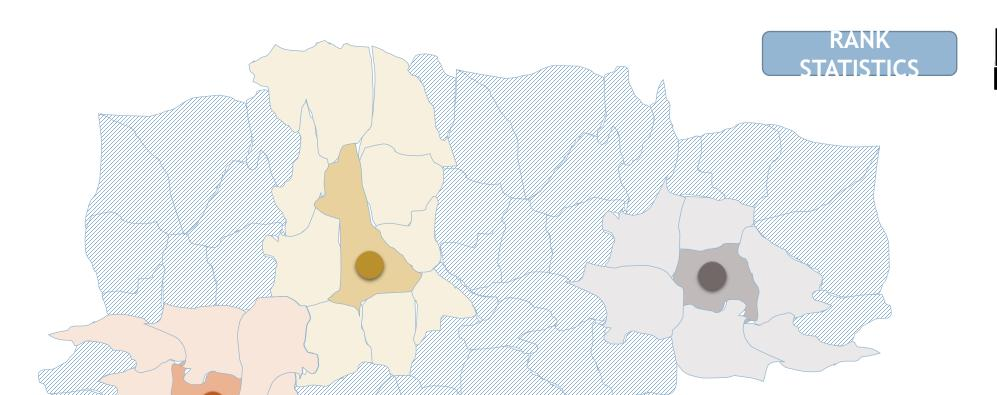


# There are at 8 Types of Voting Experiences



### Splitting a Modified Jurisdictional





DD	V	CVAP
6.54	5,465	6,546

Statistic	Ex. Value
Average Driving Distance	5.78 minutes
Number of Voters	1,564
Citizen Voting Age Population	2,042

# Minimizing Ballot Styles per Precinct

